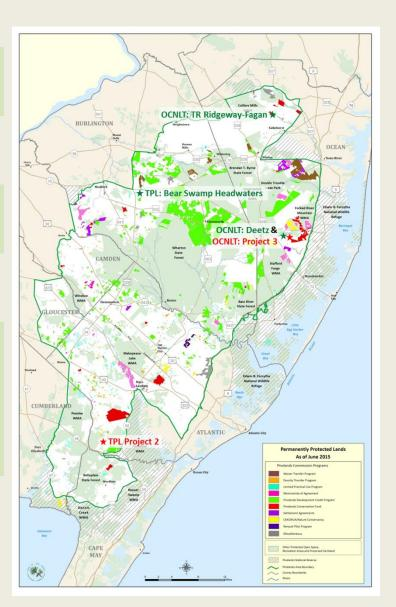




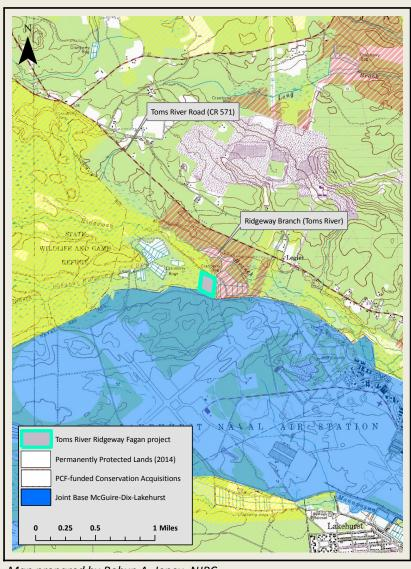
PCF 2015 Round of Applications

October 2015	P&I Committee approved PCF grants for 5 projects (\$750,000 allocated)
December 2015	2 Ocean County projects closed
January 2016	Grant agreements executed for 2 Ocean County projects
February 2016	P&I Committee approved deadline extension for remaining 3 projects
May 2016	Grant agreement executed for Burlington County project P&I Committee approved advance funding for Burlington County project
June 2016	Burlington County project closed 6/30: deadline for remaining 2 projects





OCNLT: TR Ridgeway-Fagan

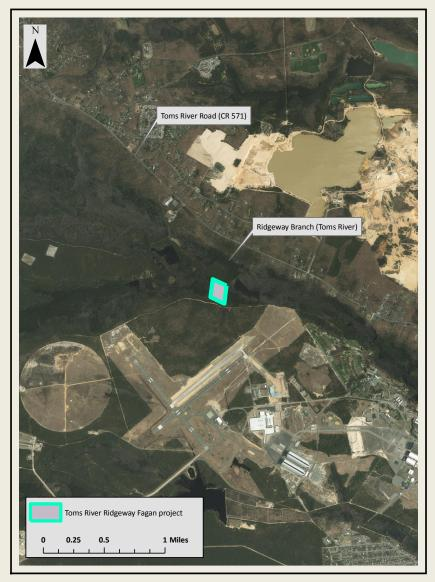


Jackson Township

- **Toms River Corridor**
- Forest Area
- ♣ 11.38 acres
- Features:
 - Adjacent to Colliers Mills WMA, county- and municipallyowned conservation land
 - Ridgeway Branch of Toms River
 - Pristine pitch pine lowlands
 - ★ T&E sitings and habitat



OCNLT: TR Ridgeway-Fagan



Project Details				
Size (deed):	11.3821 acres			
Total cost:	\$33,000 (\$2,899/acre)			
PCF Allocation:	\$11,000 (33.3%)			
Ultimate Landowner:	Ocean County Natural Lands Trust			

Project Status			
Closed	12/8/2015		
Grant Paid?	No; awaiting filed DCR and reimbursement request		



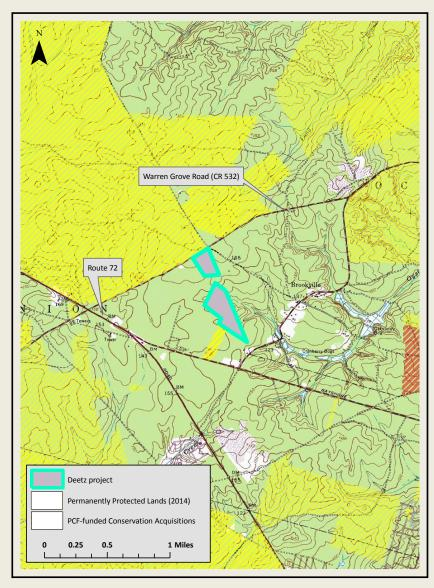


Photos by Paul Leakan, NJPC

Map prepared by Robyn A. Jeney, NJPC



OCNLT: Deetz



- **Barnegat Township**
- Ocean County Forest Area
- \$ 61.44 acres
- Features:
 - Adjacent to Greenwood Forest WMA
 - ✗ Pine-oak uplands
 - ⋆ Oyster Creek tributaries
 - ★ T&E sitings & habitat
 - Preservation of approved development lot



OCNLT: Deetz



Project Details			
Size (deed):	61.44 acres		
Total cost:	\$247,500 (\$4,028/acre)		
PCF Allocation:	\$82,500 (33.3%)		
Ultimate Landowner:	Ocean County Natural Lands Trust		

Project Status			
Closed	12/10/2015		
Grant Paid?	No; awaiting filed DCR and reimbursement request		



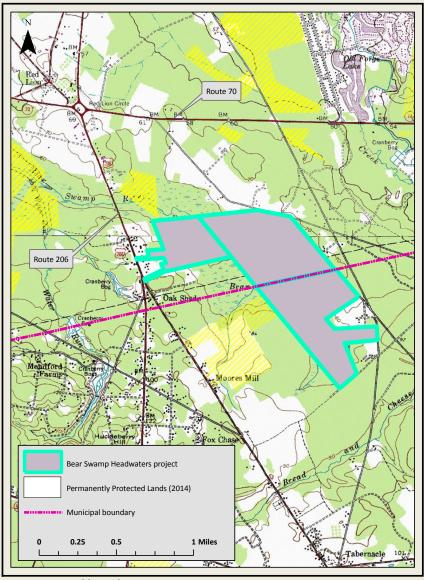


Photos by Paul Leakan, NJPC

Map prepared by Robyn A. Jeney, NJPC



TPL: Bear Swamp Headwaters

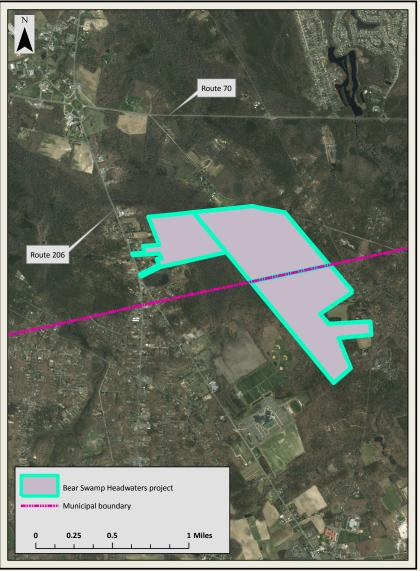


Map prepared by Robyn A. Jeney, NJPC

- Southampton & Tabernacle townships
- Bear Swamp (Rte 206)
- Regional Growth Area & Rural Development Area
- \$ 414.49 acres
- Features:
 - Adjacent to Bear Swamp at Red Lion Preserve and PDC deedrestricted land
 - Bear Swamp River tributaries
 - Forested wetlands
 - ★ T&E habitat



TPL: Bear Swamp Headwaters



Project Details			
Size (survey):	414.489 acres		
Total cost:	\$600,000 (\$1,448/acre)		
PCF Allocation:	\$150,000 (25%)		
Ultimate Landowner:	New Jersey Natural Lands Trust		

Project Status			
Closed 6/10/2016			
Grant Paid?	Yes; awaiting settlement statement, deed and filed DCR		





Map prepared by Robyn A. Jeney, NJPC

Photos by Paul Leakan, NJPC



Remaining Projects

- A project in Ocean County
 - Status: one of landowners in disagreement over price; non-responsive
- **A project in Atlantic County**
 - Status: landowner in disagreement over price; taking property off market
- Both projects previously granted extensions to June 30, 2016
- Grant allocations for both projects will expire on June 30, 2016





Photos by Paul Leakan, NJPC



2015 PCF Available Funds







Initial funds available: \$750,000

Allocation Area	# Projects	Allocated	Paid	Acres
Ocean County Forest Areas	1	\$82,500	\$	61.44
Toms River Corridor	1	\$11,000	\$	11.38
Bear Swamp (Rte 206)	1	\$150,000	\$150,000	414.49
Total	3	\$243,500	\$150,000	487.31





Photos by Paul Leakan, NJPC



PCF Next Steps

- Receive final submissions from and pay out grants to projects
- New round?
- Pursuit of consistent funding
- Will discuss and return with recommendations to consider at future P&I Committee meeting

